

JANUARY 2017

Newsletter

Highlights:

- **Traylor Ranch** Pg 2
- Parks Master Plan Pg 3
- **New Year Resolutions** Pg 4
- Lost/Found & Classifieds Pg 5
- Arena Pg 5
- Membership Ad Fees Pg 6
- Morgan Ranch Pg 7
- New Acting Superintendent Pg 8
- Hidden Falls Expansion Pg 9, 10
- Welcome Andy Fisher Pg 11
- Leave Only Hoof **Prints** Pg 12
- **Membership** Forms Pg 14
- Next Meeting Pg 15

PRESIDENTS MESSAGE by Maureen Henderson

Best wishes to everyone for a Happy and Healthy New Year. We had a great holiday party where fun was had by all. Thanks to everyone who came to celebrate. Liz once again put together a great slide show of events held by LBHA throughout the year.

The only business we accomplished at the party was to hold our election of 2017 officers and directors. You will find their names set forth on page 2 of this Newsletter.

I would like to welcome our new board and thank those of you who volunteered to serve another year. I will be out of town for the January meeting, however, it is at this meeting that we will begin putting together our schedule of events for the upcoming year. Please join us and bring forth your ideas for things you would like to see happen in 2017. We have a beautiful arena and welcome suggestions for more fun events to be held there, weather permitting. Remember, this is your organization and we aim to please.

Finally, although we all like to have fun and ride our horses as much as possible, please remember that our organization needs to continue to be diligent about trails. This is the reason LBHA came into existence and there continues to be a growing demand for more trails in our area by multiple user groups. We need to stay on top of development and other factors that affect our trails. Also, if possible, we need to help out with trail maintenance along with other user groups. And, of course, we have our very own Travlor Ranch, where we certainly can use some more volunteer help on work days.

Hope to see you at the meetings and out on the trail.



www.lbha.us Website to LBHA has been changed!

SUPPORTING LBHA HELPS SAVE AND MAINTAIN OUR TRAILS, THE ARENA AT THE PARK , TRAYLOR RANCH AND THE RURAL LIFESTYLE

2016 OFFICERS AND BOARD MEMBERS

COMMITTE HEADS

PRESIDENT:	Maureen Henderson	916-663-9362				
VICE PRES:	Melanie Warlow	408-621-0138				
TREASURER:	Janis Rau	916-652-0894				
SECRETARY:	Barbara Heyward	916-652-4781				

BOARD OF DIRECTORS

Dav	916-663-3437						
Flo	916-663-3437						
Gre	916-804-5659						
She	916-652-8009						
Kat	916-652-5204						
COMMITTEE HEADS							
Trail Info.	Robert Sydnor	916 335-1441					
Trail Maint.	Open						
Historian	Donna Kelly	916 956-6248					
Publicity-	Liz Daffner	916-708-1244					
Horseshow	Janis Rau	916-652-0894					
Traylor Ranch	NR Dave Faoro	916-663-3437					
County Liaison-Trails Open							
Newsletter	Denise Howell	916-207-2543					
Arena	Kathy Dombrowski	916 652-5204					
Arena	Denise Howell	916-207-2543					
Membership	Kathy Dombrowski	916 652-5204					

PLACER COUNTY PARKS ADMINISTRATOR Andy Fisher 530 889-6819

PLACER COUNTY AG COMMISSIONER

Joshua Huntsinger

530 889-7326

CALIFORNIA STATE PARKS – Gold Fields DistrictJason De Wall (Supervisor)916 988-0205Brian Moses (trails maint super)916 240-7198State Parks Dispatch916 358-1300(Call above number for incidents in State Parks)

One way to stop a runaway horse is to bet on

him.

Jeffrey Bernard





TRAYLOR RANCH NATURE RESERVE

Have you been out to Traylor Ranch?

The trails are in pretty good shape. Come out and enjoy.

I'd like to thank all of the volunteers who helped out this year. Without your help, we would not have this great park.

Also, I'd like to remind you to donate to TRNR. It is those donations which cover our fuel, mechanical fixes, etc. Just send a check to LBHA with TRNR in the info box.

Go mark your calendar now for March 25, 2017. That is our first workday for the year. And then we have a workday every 4th Saturday of the month.

If you have any questions, don't hesitate reaching out to me.

Dave Faoro

TRNR Committee Chairman, dave lbha@faoro.us





```
Page 3
```

Preparation of new Master Plan for Parks and Trails within Placer County

by Robert H. Sydnor, A.E.R.C. California State Advocate for Trails, and A.E.R.C. Trail Master January 2017

On October 25, 2016, the Placer County Board of Supervisors voted to retain a consulting planning firm to develop a **Ten-Year Master Plan for Parks and Trails** within Placer County. In early 2017 there will be a number of meetings of **"focus groups"** to provide input from citizens and stakeholders. Various equestrian organizations who are vitally interested in trails within Placer County need to provide one trails expert who is also qualified in long-range planning (with one designated alternate) to participate in upcoming meetings in Auburn.

This is an important opportunity for a number of equestrian groups in the Placer County and the Mother Lode region to be involved in the development of the Ten-Year Master Plan for Parks and Trails. It is important for equestrians to realize that they need to participate with a **unified and consistent voice** during the long-range planning process. This means: no internal squabbling. **Consensus build-ing is needed among equestrians.** This is not about current predicaments with strident opinions, but instead, is a **long-term prescient vision** for the next ten years.

Placer County Parks Administrator Andy Fisher has informed equestrians that the new Master Plan will include consultations and coordination with Nevada County trails, trails within the Auburn State Recreation Area, and the U.S. Forest Service (= Tahoe National Forest, American River Ranger District in Foresthill). After all, when we equestrians ride a horse across an unseen political boundary, the horse only cares about the **connectivity of the trail**, its **proper trail maintenance**, and whether (or not) the **new timber bridge** was built to published federal standards for equestrian bridges. Equestrians want all new timber bridges to be properly built to federal standards. For example, several *new* timber bridges within ASRA do not meet long-time published federal standards (weak structural railings; lack of guide railings at the bridge approach).

Local equestrians who use Hidden Falls Regional Park will be pleased to learn about the park expansion with an increase from about 30 miles of trails (currently) to a potential of about 60 miles in the future. But local equestrians have adversely learned that horse-trailer parking is a serious issue at Hidden Falls Regional Park. The parking lot is severely congested by hikers and mountain bikers on weekends. Horse trailers need a lot of extra space for adequate parking. Therefore, prescient and farsighted planning would include larger parking lots closer to the Bear River that are *only* for horse trailers.

A collateral insight is the ASRA Olmstead Loop at Cool in El Dorado County: there are two entirely *separate* parking lots: one dedicated for horse trailers, and another one (near the fire station) that is *only* for hikers and mountain bikers. **Separate parking lots** are created by prescient long-range planning, not by happenstance.

Another relevant example is the equestrian assembly area at the Auburn Overlook. This parking lot is *only* for equestrians, and it is a \$10 fee-based parking lot. But adjacent to the south, is an entirely free parking lot for automobiles that is used by hikers and skateboarders. This is a notable win-win situation for equestrians. The free parking lot is owned and operated by the Auburn Recreation District, and it is properly signed for NO horse trailers (and we equestrians quickly agree with that restriction, since we prefer separate parking lots).

The presidents of Mother Lode equestrian organizations need to nominate their **qualified trails specialist** to participate in the development of the Ten-Year Master Plan for Parks and Trails within Placer County. Please e-mail the name of your qualified trails expert to **Andy Fisher, Placer County Parks Administrator** at: AFisher@placer.ca.gov

PAGE 4

10 Horse New Year's Resolutions

If your horse could make a resolution for the new year what would it be? Here are just a few possibilities that I think our own horses would come up with!

I will eat healthier and double my daily ration of apples and carrots.

I will become an easy-keeper and eat more cookies.

I won't be lazy and will eat more alfalfa and grain.

I will not kick the feed room door in — I will learn to open it properly.

I will not bite the kind hand that feeds me, from now on I only bite empty hands not feeding me and the farrier's butt.

I will use my time more wisely and tear out my slow feeder which wastes too much good eating time.

I will not beg for treats. From now on, no treats and I fake colic until you tempt me with treats.

I will lose weight. Ha! You lose weight first who's riding who?

I will not eat my blanket unless it tastes good next time.

I will share my food with the less fortunate and drip mash all over my stall walls and door for the rats to enjoy.

Or you could up my feed and I can gain weight and we will balance each other out.
Cool, give it to me, especially the cookies. It will help with #1.
Good! You should go to the gym. Do lots and lots of leg days and be sure not to ride the next dew days or you will lose all the benefits of leg training because we all know that when you ride the horse does all the work.
I can just stand there instead of doing all that silly working stuff — standing still will make it a lot easier for you to stay balanced.
You want me to dump you <i>after</i> the jump from now on so technically you will make it over more fences?
Uh, yeah, no to the dog. Walk me instead to the special grassy area that you love so much. I won't even make you pick up my poop in a baggie and carry it home.
It's easy, you can always tell the time by when you last ate and how long until they next meal.
Good because I have been trying to tell you for a long time now that you are not giving me enough carrots for my eyes in order to see proper distances to fences.
Hahaha yeah right. You have a horse!
See my answer to resolution #9 above.

What You Say

What Your Horse Says



ARENA

ARENA:: Please NO TRAILERS or HORSES on the asphalt parking lot. ALSO, no barrels, poles or other equipment may be used in the arena. Small Orange cones are OK. Trainers must have an Arena Use form submitted annually as well as the proper insurance naming LBHA and Placer County as "Also Insureds." If Insurance is cancelled 2 times or more, the permit is no longer valid. Trainers MUST contact LBHA with the time and number of students that will be in class, 24 hrs before the lesson. (All Forms are on LBHA Website at LBHA.us)

Pride is no longer doing maintenance, now have a new company that knows what to do. A new sign up has gone up on the trail for Trail Right of Way. Horses have the right of way. The swing over the creek is gone. The pile of red dirt in the gravel parking lot before the red gate was dumped with out permission. As soon as Roads can get to it they will remove it. If anyone needs some fill dirt, they can take all they want.



Page 5



Your Business Card Ad Here





stablesatwillowcreek.com info@stablesatwillowcreek.com

PAGE 6

MEMBERSHIP

Please renew your membership.

If you are not getting e-mails from LBHA, we may not have the correct e-mail or you are blocking LBHA. The Newsletter goes on line the first week of each month, so if you do not get a notice, just check the webpage and then get the correct e-mail to LBHA.

All Memberships NOW renew every January 1 so those of you that have memberships that expire in June have an extension to December 31st.

Being an LBHA Member is a great way to give back to our community.

We thank you in advance.



LBHA NEWSLETTER

 \bigstar

 \Rightarrow

 \Rightarrow

 \bigstar

 \Rightarrow

 \bigstar

 \bigstar

 \bigstar

 \bigstar

 \bigstar

 \Rightarrow

 \bigstar

 \Rightarrow



PROBLEM — MORGAN HORSE RANCH AT PT. REYES IS AT RISK OF CLOSURE

Sacramento Valley Morgan Horse Club (SVMHC) is requesting your support to help save the Morgan Horse Ranch at Pt. Reves before it is too late.

DONATE—MAKE CHECK OUT TO Sacramento Valley Morgan Horse Club (SVMHC)—MARK CHECK "FOR MORGAN HORSE RANCH ONLY" (Goal= \$5,000 Received=\$2,805)

MAIL CHECK—Connie Barker, 4340 Garfield Ave., Carmichael, CA 95608

LETTER OF SUPPORT-TO PRESENT TO NATIONAL PARK SERVICE OFFICIALS

"LIKE" FACEBOOK PAGE—FRIENDS OF PT. REYES MORGAN HORSE RANCH (Goal=1,000 Received=222)



Point Reyes National Seashore Morgan Horse Ranch

New Acting Superintendent within the Auburn State Recreation Area, California Department of Parks & Recreation

by Robert H. Sydnor, A.E.R.C. California State Trails Advocate

January 2017

The new Acting Superintendent for the Auburn State Recreation Area, California Department of Parks and Recreation, is Michael Howard. His cell phone number is 530-823-4173, and the general phone for ASRA Headquarters remains 530-885-4527.

In November 2016, the former ASRA Superintendent, Michael Schneider, transferred to become the California State Parks Superintendent for the Sacramento Historic District. His office is within Sutter's Fort. We miss Michael Schneider a lot; he was very helpful to equestrians.

Equestrian groups within the Placer County and Mother Lode region will need to update their newsletters and directories with the current administrative information for the Auburn State Recreation Area.

ASRA is still working on its new General Plan. However, planning process is seriously behind schedule because the U.S. Bureau of Reclamation is "very slow" for multiple adverse reasons. One planning meeting was held for the general public on November 12, 2015. It was heavily attended at a public school auditorium in Auburn by hundreds of interested citizens. But there has been no progress for over one year because of the Bureau of Reclamation has internal problems (retirements of previously knowledgeable staff, new federal staff who lack planning abilities, etc.). Therefore, equestrian groups should not blithely assume that everything is all right for the ASRA General Plan, when (frankly) it is not.

Placer County is currently developing a new Ten-Year Master Plan for Trails, and this includes continuity of trails within the Auburn State Recreation Area. Sadly, there is nobody within ASRA to coordinate the trail planning process. Equestrians would like to see a smooth planning process for horse trails at the County-State level but this is currently lacking.

For example, equestrians are would like to see the washed-out bridge rebuilt across the American River for trail access from Oregon Bar (near the site of the ill-fated Auburn Dam) directly to the Olmstead Loop.

Secondly, the current Park Ranger staff within the Auburn State Recreation Area is seriously short -handed due to transfers, lateral promotions to other state parks, and retirements of long-time knowledgeable ranger staff.



Hidden Falls Regional Park Trails Network Expansion Project

Placer County is requesting **your involvement** in planning the future of Hidden Falls Regional Park. The county is in the beginning planning stages for the **expansion of the trail system** from Hidden Falls Regional Park to the Bear River. Through the county's partnership with the Placer Land Trust, more than 2,500 acres of open space near the park has been acquired for preservation of oak woodland, wild-life habitat and public recreation through additional trails.

At completion, the expansion of the park could result in **4,000 acres** of contiguous open space with a trail system approximately **60 miles** in length.

The next steps for the Hidden Falls expansion will be **public outreach** and **environmental review**. Before any physical expansion of the existing trail system on these other parcels is undertaken by the County, this process will analyze existing use, traffic patterns and the **current parking situation**.

As many of you know, visitation at Hidden Falls has increased dramatically since its 2013 opening. Using actual data from current use will help us plan for long-term management strategies, provide for sustainable parking solutions which limit impacts on adjoining neighborhoods, improve the current user experience and define future opportunities.

Study Locations:

The proposed expansion areas are located north and northeast of the existing park and consist of the areas known as **Taylor Ranch** (321 acres) and **Harvego Bear River Preserve** (1,773 acres), as well as privately-owned parcels with trail easements, such as the **Liberty Ranch** (313 acres). The trails will also cross the **Kotomyan Preserve** (160 acres) and the **Outman Big Hill Preserve** (80 acres). Please refer to the map for the locations of these properties in relation to the existing park area. In addition to the expansion of the multi-use trail network, the project would include **two bridges across Coon Creek**, parking areas, roadway improvements, and other park amenities that would meet the high demand for trails, reduce overflow parking on local roadways, and increase public safety.

Study Process:

The county is in the early stages of planning and will be conducting **biological and cultural re-sources surveys**, traffic counts on area roadways and **trail mapping** to gather information to support the required planning and permitting documents. The trail layout will be designed to maximize the use of existing trails and roadways and minimize disturbance of natural resources.

Additional parking opportunities will be explored as a part of the environmental review process. Please be aware that the county will be conducting the traffic and natural resources studies described above in December 2016, and again in the spring of 2017.

How You Can Help:

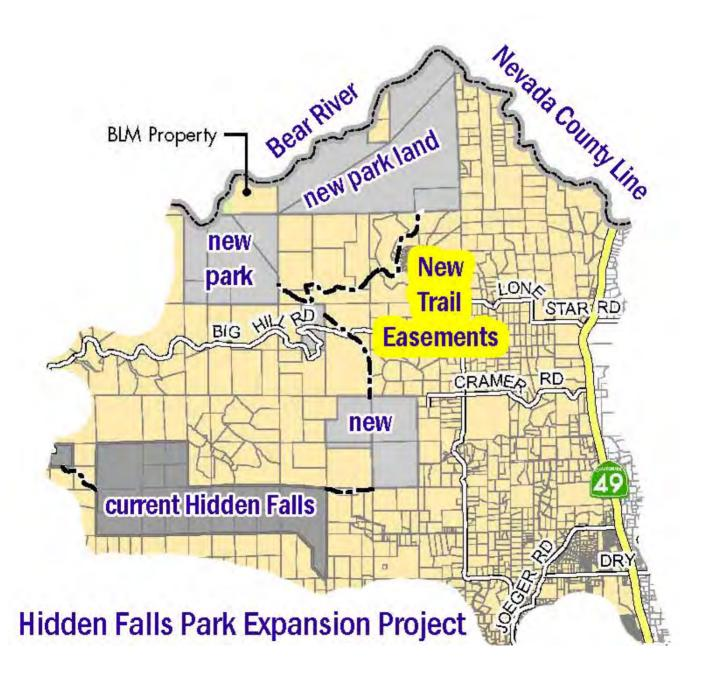
The county is providing this report to inform you of these early planning efforts and to seek your input on the project. If you would like to **join the electronic mailing list** to receive future updates on this project, please sign up for automatic updates through our Placer County website.

Just click on the green "Newsletter Sign Up" button at the bottom of our website < www.placer.ca.gov >, submit your e-mail address, and then click on the button for the **Hidden Falls Park Trails Expansion Project**.

(cont'd from pg 9)

If you don't have access to email, send a written request to be added to the mailing list to Lisa Carnahan, Placer County Parks Division, 11476 "C" Avenue, Auburn, CA 95603.

The county will provide **regular updates** to those on the mailing list as we move forward with these preliminary planning efforts for **expanding the trails network** beyond the current Hidden Falls Regional Park.



Welcome Andy Fisher, Parks Administrator

Last spring, John Ramirez retired as Placer County Parks Administrator after a distinguished career of many decades in public service. During the summer 2016, John Ramirez and his daughter hiked the entire 211-mile John Muir Trail to celebrate his county retirement. John is now playing tennis and hiking trails within his own Placer County Parks.

The new Placer County Parks Administrator is Andy Fisher, effective September 2016. Andy has 29 years as a senior civil servant within Placer County, and equestrians are quite pleased with his well-deserved promotion.

Andy Fisher is now deeply involved with the new 2017 Master Plan for Placer County Trails, and the third phase of park acquisition for Hidden Falls Regional County Park.

In January 2017, Andy will be hiring a new Senior Planner within Placer County Parks to replace his former position. Equestrians will look forward to that update in the near future. The new Senior Planner will be particularly involved with the preparation of the new Master Plan for Placer County Trails, and the Supplemental E.I.R. for the expansion of Hidden Falls Regional Park with its linking trails system leading northwestward into Nevada County.



His contact information is:

Andy Fisher, *Parks Administrator*Parks and Grounds Division
Dept. of Public Works and Facilities
Placer County *Mail to:*11476 "C" Avenue, Auburn, CA 95603 *Physical office:*2855 Second Street, Auburn
Office phone: 530-889-6819
Cell phone: 530-613-5568

Page

PAGE 12



The Placer County Parks Division has partnered with several equestrian based organizations to develop and implement the "LEAVE ONLY HOOF PRINTS"

program. Leave Only Hoof Prints is a program where horses leave only great impressions.

- G To those who have already picked up after your horses, THANK YOU!
- O not spread manure to the adjoining grass and bushes.

Take it home with you.

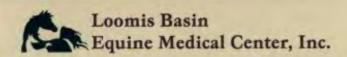
- Please pick up all manure around your trailer. Please do not clean out your trailer at any staging area Take it home with you.
- **LEAVE ONLY HOOF PRINTS**

in the staging, parking and picnic areas. Includes Hidden Falls, Traylor Ranch, Sterling Point Staging Area, & the LBHA Arena Trailer Parking areas (in front of Red Gate and in actual Trailer Parking Area.





Page 13




Office Hours Monday thru Saturday 8:00am - 6pm Appointment Hours Monday thru Saturday 9:00am - 5pm

In-house & Ambulatory Emergency Services available 24 hours/7 days

(916) 652-7645 2973 Penryn Road Penryn, CA 95663 Visit us at: (bemc.com

DOCTORS Langdon Fielding, DVM, Dipl ACVECC Catherine Jacobs, DVM Jill Higgins, DVM Robert Morgan, DVM Diana Stolba, DVM Eduardo DeLaCruz, DVM Jennifer Mayer, VMD Emily Wilson, DVM Elizabeth Howard, DVM

Jason Errico, DVM Dipl ACVS - Surgery Dominic Dawson Soto, DVM Dipl ACVIM - Internal Medicine



Knicker Knob s t a b l e



Conveniently located near Horseshoe Bar Road and Auburn Folsom Road and within riding distance to the Folsom Lake trails. Knicker Knob has long been known in the Gold Country equestrian community for producing safe and knowledgeable horsemen.

Boarding/Lesson special: Boarders at Knicker Knob Stable can participate in free lessons every Friday 5:30–7pm during Daylight Savings Time. Non-boarders can trailer in for lessons for \$20 each. Lessons are taught by Terry Haney.

Boarding barn stalls | pipe corrals | pasture from \$305

Amenities 140' X 70' lighted arena | 50' round pen grass turnout | large wash rack | indoor grain room tack rooms | bathroom | refrigerator | shaded picnic area

Riding lessons Offered by our teaching staff with a combined experience of 60 years of teaching. Group \$25 | semi private \$30 | private \$40

LOOMIS, CALIFORNIA

No expiration

Terry 916.778.8651 Kathy 916.204.0346 www.knickerknobstable.com Facebook.com/KnickerKnobStable

TAUL	17									L	D П /		IVVJL	CIICN
LOOMIS BASIN HORSEMEN'S ASSOCIATION	RELEASE AND HOLD HARMLESS AGREEMENT	The Undersigned assumes the unavoidable risks inherent in all horse-related activities, including but not limited to bodily injury and physical harm to horse, rider and spectator. The Undersigned acknowledges that horse-related activities are dangerous and that horses themselves have unpredictable temperaments which can sometimes cause injury. The Undersigned acknowledges that	even the most experienced horse event sponsor, participant or horse owner cannot predict how each individual horse will react in a variety of situations and cannot guarantee my safety. THEREFORE,	BY SIGNING BELOW, I KNOWINGLY ASSUME THE UNAVOIDABLE RISKS IN- HERENT IN ALL HORSE-RELATED ACTIVITIES, WHETHER KNOWN OR UN- KNOWN, INCLUDING BUT NOT LIMITED TO BODILY INJURY AND PHYSICAL	HAKM TO HOKSE, KIDEK AND SPECTATOK, AND AGKEE TO THE FOLLOWING ON BEHALF OF MYSELF AND MY SPOUSE, IF ANY: 1. I HEREBY RELEASE AND DISCHARGE LOOMIS BASIN HORSE- MEN'S ASSOCIATION ("LBHA"), THE LBHA BOARD OF DIRECTORS, ALL LBHA OFFICERS AND INDIVIDUAL CLUB MEMBERS AND THEIR AGENTS, EMPLOYEES, OR REPRESENTATIVES, AS WELL AS PLACER COUNTY, (HEREINAFTER COLLECTIVELY KNOWN AS "RELEASEES") FROM ALL AC-	TIONS, CLAIMS OR DEMANDS I MAY NOW OR HEREAFTER HAVE FROM IN- JURY, DEATH OR DAMAGE RESULTING FROM MY PARTICIPATION IN ANY HORSE-RELATED ACTIVITIES SPONSORED BY LBHA, AT LOOMIS BASIN HORSEMEN'S ARENA OR AT ANY OTHER LOCATION. 2. I also EXPRESSLY WAIVE any rights I may have under California Civil Code 81542 which states: "A canonel release dones not strong to claime which the credition does not known	or suspect to exist in his favor at the time of executing the release, which if known by him must have materially affected his settlement with the debtor."	The second of a second second a second s	my benefit. I HAVE READ THIS RELEASE AND WAIVER OF LIABILITY AND INDEMNITY AGREEMENT CARFFULLY AND COMPLETELY. AND FULLY UNDERSTAND ITS	CONTENTS. I AM AWARE THAT THIS IS A RELEASE OF LIABILITY AND A CONTRACT BETWEEN MYSELF AND RELEASEES, AND I SIGN IT OF MY OWN DEDEE WILL I FULTURE ACREET THAT NO ODA'T DEDEESENTATIONS STATE	MENTS OR INDUCEMENTS APART FROM THE FOREGOING WRITTEN AGREE-	SHALL REMAIN IN EFFECT UNTIL REVOKED IN WRITING BY ME. Signature(s)	Name (s) Age, if minor	If minor, Parent or Guardian must sign Name of Parent or Guardian:
HIP FORM EN'S ASSOCIATION	nded in 1984, is a non-profit informa- de Arena at the Loomis Basin Commi-	nd the preservation of the Rural Life- BUSINESS (\$25)	Please submit business card for	CHECK AREAS OF INTEREST	Trail Riding Western Horseshows B Endurance Dressage Roping/Cutting Other	n Fund or to the Traylor Ranch uctible and will be used for construction inCommunityy Park, and for Mainte- pkeep of the Traylor Ranch Nature	e to members at \$500 and \$10 to non-		Date	Juniors	Zip		Make Checks out to LBHA and mail to:	LBHA P.O. Box 2326 Loomis CA 95650
MEMBERSHIP FORM LOOMIS BASIN HORSEMEN'S ASSOCIATION	The Loomis Basin Horsemen's Association , founded in 1984, is a non-profit informa- tional and awareness or conviration dedicated to the Arena at the Loomis Basin Commu	nity Park, Loomis Basin Trails, Traylor Ranch, and the preservation of the Rural Life- style		NEW MEMBERSHIPKENEWAL PLEASE INDICATE COMMITTEE(S) YOU Would Like to Serve On	— Arena Membership Trail Phone Publicity County Liaison Mowsletter Anywhere Mork Days Anywhere	I would like to contribute to the Equestrian Fund or to the Traylor Ranch Fund. Contributions to either Fund are Tax Deductible and will be used for construction and maintenance of the Arena at the Loomis BasinCommunityy Park, and for Maintenance of Basin Trails OR for Maintenance and upkeep of the Traylor Ranch Nature Reserve.	TRAILER PARKING KEYS: Keys are available to members at \$500 and \$10 to non- LBHA members. Check here If you need a Key	KEY NUMBER to be filled in by LBHA)	NameBusiness name:	Address	City	Phone E-Mail Address	AMOUNT ENCLOSED for DUES , TRAIL/ARENA FUND, Or KEYS	TRAYLOR RANCH FUND (Please make out a separate check)

PAGE 14

LBHA NEWSLETTER





Page

15

Liz Daffner Financial Advisor

(916) 905-7526 919 Reserve Drive Roseville, CA 95678 liz@diligencewm.com www.diligencewm.com

Plan Today for a Better Tomorrow

Securities and investment advisory services are offered solely through Ameritas Investment Corp. (AIC). Member FINRA/SIPC. AIC and Diligence Wealth Management are not affiliated. Additional products and services may be available through Elizabeth Daffner or Diligence Wealth Management that are not offered through AIC. CA Lic. #0G96786

Next Meeting

January 18, Weds Round Table, Horseshoe Bar Rd. Loomis Eat 6:30. Meet 7:00, 2017 Meeting and event planning. Bring your ideas!

2017 Meetings are the 3rd Wednesday of every month.

Please watch the Newsletter and Website for scheduled topics.





11601 Blocker Drive, #200 Auburn, CA 95603 BRE#01914042

Direct: (916) 531-8804 Fax: (530) 328-1901 MikeLutzker.re@aim.com www.homesalesplacercounty.com



Mike Lutzker REALTOR® For all Your Real Estate Needs Including Ranch & Vineyard Properties

PAGE 16

LBHA NEWSLETTER







From the Loomis Basin Horsemen's Association



ABOUT LBHA

The Loomis Basin Horsemen's Association founded in 1984 is a non-profit 501 (C) 3 information and awareness organization dedicated to the South Placer County Trails, Traylor Ranch, the Arena at the Loomis Basin Community Park and the Preservation of the Rural Lifestyle.

Loomis Basin Horsemen's Association P.O. Box 2326 Loomis CA 95650

> E-MAIL: Ibha@garlic.com

We're on the Web! See us at: Lbha.us

Get Info on Trails The Arena at the Park Meetings Clinics Traylor Ranch LBHA Horseshow